







- | | | |
|---|---|---|
|  Subject Property |  I-3 - Heavy Intensity Industrial District |  PUD - Planned Unit Development District |
| Zoning District |  PUBLIC - Public District |  City Limit Boundary |
| | |  IGA Annexation Growth Boundary |

PIN: